



MEMORANDUM

FOR: The Regional Director

DENR-EMB, MIMAROPA Region Roxas, Blvd., Ermita, Manila

THRU: The PENR Office

FROM: The Chief, EMS-Marinduque

SUBJECT: INVESTIGATION/INSPECTION REPORT RE:

LETTER-COMPLAINT FROM A CERTAIN MARITZ LUNA REGARDING THE ALLEGED ILLEGAL STRUCTURES/SQUATTERS WITHIN THE 20-METER SHORELINE IN BARANGAY

YOOK, BUENAVISTA, MARINDUOUE

DATE : 03 September 2021

A. Basis/References:

Memorandum regarding the above subject dated August 31, 2021 with IIS No. R4B-2021-009918 was referred to this Office on the same date with instruction to conduct an inspection/investigation on the complaint of Ms. Maritz Luna. And as per instruction, this Office coordinated and informed OIC-PENR Officer Imelda M. Diaz regarding the complaint, wherein, she instructed her Technical Services Division Chief, Engr. Cynthia U. Lozano, to send representative(s) in the conduct of investigation/inspection activity.

B. Action Undertaken:

Be informed that on September 02, 2021, a multi-sectoral field investigation/inspection was conducted regarding the complaint in coordination and representation from concerned government agencies, as follows:

	Agency/Office	Representative/s
I.	EMS-Marinduque	1. EMS Chief Rolando Z. Capistrano
		2. EnMO Jonathan M. Motol
II.	DENR-PENRO,	3. AA/DPLI/PO Dina M. Sajul
	Marinduque	4. Forest Technician I Brian F. Iñigo
		5. Forest Technician I John Andrew M. Magculang
III.	Office of the Municipal	6. Tax Mapper Engr. Glen Villavicencio
	Assessor, LGU-	
	Buenavista, Marinduque	
IV.	LGU-Yook, Buenavista	7. Brgy. Kagawad Leoncio R. Delos Santos

Be also informed that copies of said Memorandum including the attached letter-complaint of Ms. Luna had been provided to the Office of the Municipal Assessor of Buenavista and LGU-Yook, Buenavista for their references. In return to our request, Engr. Villavicencio, from the Office of the Municipal Assessor, provided copies of Tax Declaration No. 02-005278 (Cadastral Lot No. 5156 in the name of Norberto Luna Et.Al as the owner) and Tax Declaration No. 02-005327 (Cadastral Lot No. 6006 in the name of Rosenda M. Luna, as the owner) both located in Brgy. Yook, Buenavista, Marinduque.

After the coordination and discussion including gathering of pertinent documents with the concerned offices for references, the party immediately proceeded for the investigation/inspection and gathered information in the subject area being complained. The party interviewed certain persons who are presently occupying and/or squatting within the shoreline, and also coordinated and had chanced to interview the complainant, Ms. Luna.

C. Findings/Observations:

- 1. In the subject area being complained by Ms. Luna, three (3) active structures made-up of light materials and two (2) abandoned/demolished structures had been noticed. According to Engr. Villavicencio and AA/DPLI/PO Sajul, they confirmed that as per Technical Description (of Lot No. 5156, PSU-186079, Portion) and projection with the Cadastral Map, the said structures, which were built adjacent to Lot No. 5156 owned by the Luna Family and facing Tablas Strait, are within the Salvage Zone.
- 2. According to Kagawad Delos Santos, three (3) families are residing in the subject area, namely: 1. Mr. Oscar Medina; 2. Ms. Teresita Reanzares; and 3. Ms. Clemencia Villavicencio. In an interview with Mr. Medina, a fisherman and one of the settlers, it has been found out that they had no legal documents (e.g. title, lease, etc.) to reside in the subject area although they had been there for so many years. He also added that Sangguniang Barangay Yook has not prohibited them to reside in that particular area since then due to their job.

D. Attachments:

- Tax Declaration No. 02-005278
- Tax Declaration No. 02-005327
- Cadastral Map
- Lot Data Computation/Technical Description of Lot No. 5156
- Memorandum dated August 31, 2021

E. Remarks/Recommendations:

Based on the above findings/observations, there has no laws under the mandate of EMB has been violated.

To summarize, Ms. Luna is complaining several houses/structures that had been built within the 20-meter salvage zone or along the shoreline of Brgy. Yook, Buenavista wherein the government does not allow any structures.

In view hereof, this Office recommends that this complaint be forwarded to DENR-MIMAROPA Region considering that issues and concerns being raised by the complainant are related to *Lands Matters* and *Water Code of the Philippines (P.D. 1067)* for their appropriate action.

For the Regional Director's information and appropriate action, please.

ROLANDO Z. CAPISTRANO



PHOTOS/DOCUMENTATION TAKEN ON SEPT. 02, 2021
INVESTIGATION/INSPECTION RE: LETTER-COMPLAINT FROM A
CERTAIN MARITZ LUNA REGARDING THE ALLEGED ILLEGAL
STRUCTURES/SQUATTERS WITHIN THE 20-METER SHORELINE IN
BARANGAY YOOK, BUENAVISTA, MARINDUQUE



Coordination with the Office of the Municipal Assessor, LGU- Buenavista, Marinduque



Coordination with LGU-Yook, Buenavista, Marinduque






Coordination with Ms. Maritz Luna, the complainant. She is complaining several houses/structures (red arrow) that had been built within the 20-meter salvage zone or along the shoreline of Brgy. Yook, Buenavista which is adjacently located to Lot No. 5156 owned by the Luna Family.





According to Kagawad Delos Santos, three (3) families are residing in the subject area, namely: 1. Mr. Oscar Medina; 2. Ms. Teresita Reanzares; and 3. Ms. Clemencia Villavicencio. In an interview with Mr. Medina, a fisherman and one of the settlers, it has been found out that they had no legal documents (e.g. title, lease, etc.) to reside in the subject area although they had been there for so many years. He also added that Sangguniang Barangay Yook has not prohibited them to reside in that particular area since then due to their job.





Showing several structures (active and abandoned) in the subject area.



Drone shot showing the houses/structures (red circle) that had been built within the 20-meter salvage zone or along the shoreline of Brgy. Yook, Buenavista which is adjacently located to Lot No. 5156 owned by the Luna Family (yellow).

GENERAL REVISION OF ASSESSMENT

TAX DECLARATION NO. 83- 005287

PROPERTY INDEX NO. _____030-02-012-05-014

DECLARATION OF REAL PROPERTY (FILED UNDER REPUBLIC ACT NO. 7160)

Administrator_						Addre	-	_		
	DESCRI	PTION AN	D OTHER P.	APTICI	TT ATO	9 AP 1				
Location of Pro			O TRADES A	Yook,	LANGE			avista, N		disease
Location of Pro	ot		y/District)			funicipality/				
Certificate of T	itle No	Cadastral Lo		5156			ssor's Lo	307.00	Part of	
Boundaries		A 13 9/ 1					noou	Block		05
North	002(5030)Nor	berto Luna	& Floro Corral	_ South _	Seash	ore			1110000	
East	029(5155Hesus C	Corrat	West	001/5	0291Mus	n. of	Buenavi	sta	
	(State	streets, tots, or	atreams by which bo	unded or m	ames of c	wners of a	ktljolnir	ng lands)	THE REAL PROPERTY.	
		1 (a) L	AND (AGRICULTI	JRAL/MIN	ERAL)		27. 1			
OWN	ER'S DECLARATIO	ON			ASSES	SOR'S FIN	DINGS			
Kirut	Area	Value	Kind	Are		Clean		Unit Val	lues .	Market Value
			coco	1.7	847		2	60,280	0.00	107,581.7
						10.0		12.12.11		-
								19-		
										-
-		1							74	
		-	Total							*107,581.7
Total		P	Total Adjusted Marks	Value						+ 91,440.0
			I (b) PLANT	& TREES			100			
OWN	ER'S DECLARATIO			ere ere	A	SSESS	ORS FIND	WVG8	ar.	
Number and Kind	Annual Product (Quantity)	Value	Base Market Value	100%	Nustri	tree and	Annual Product Un (Quantity) Vali		Uni	t Market Value
			Adjustments:		coco t		- 19	280	-390	
			(a) Along — or	-9	-	- B		2000	200	7.102.1
	1		no at. frontage .		-					100
			(b) Kmu, to all weather rd.	-2 4			500			
			(e) Kma. to							-
			market (pots)	-4 N						-
			Total Adjustment	15 %						-
				25 %						+
			Total						- 3	109 200.00
Total		+	Adjusted Market Valu							92,820.00
	0.4	AND (RESID	ENTIAL, COMMER	CIAL, IN	DUSTRU	L. SPEC	(AL)			
OWN	ER'S DECLARATIO	ASSESSOR'S FINDINGS								
Kind	Area	Value	Xind	Area		Unit Valu	100	Adjustme	ents	Market Veter
A.V.	Ser .	I was a		AL I			1			-
	100		10.00	10 THE	HITT	OHEN	110	ć.		
	The state of the s			-	-					
				_	-		-			
	-									
Your burn open	is not the esterior in based	* exhectable	Total							
	THE RESERVE OF THE PARTY OF THE	one to the Image lang		-	-				_	

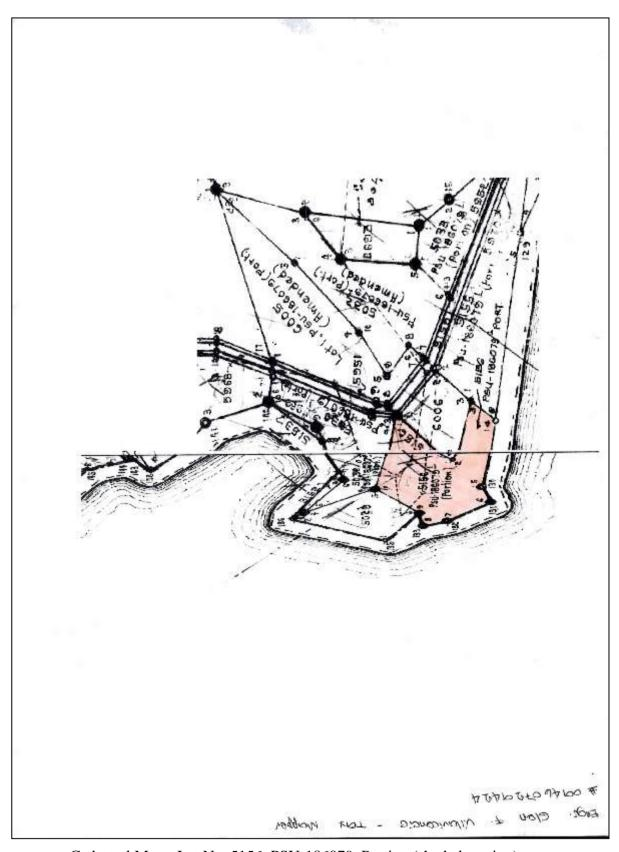
PROPERTY INDEX NO....

030-02-012-05-059

RPA FORM No. 1
TAX DECLARATION NO. 1 005327

DECLARATION OF REAL PROPERTY (FILED UNDER REPUBLIC ACT NO. 7160)

Passilla	tinistrator						Addre	58		
		DESCRIP	TION AN	D OTHER P.	ARTIC	ULAR	S OF PROP	PERTY		
Locs	tion of Prop		Recudo		rook,	-2000		vista, M	arinde	que
		Nu	mber and Sixe	00	(tieranga			unclpativi		ece)
Cert	ificate of Tit	e No		Cadestral Lot	. No	6006	Asses	sor's La	No_	059
Bou	ndaries		Carrier I			40.44	access of the	Block		OS
	North		ROAD		. South.	alessa esta esta esta esta esta esta esta	156)Nosenda	and the second		
North ROAD South 014(5156)Nosenda M. Lime East 039(5155)Jesus Corral West 014(5156)Rosenda M. Lime										
(State streets, forts, or orresons by which bounded or names of powers of ecliptining ands)										
I (a) LAND (AGRICULTURAL/MINERAL)										
OWNERS DECLARATION				1		ASSES	SOR'S FINDINGS		-	
	Klast	Area	Value	- Nort	Apr	esi.	Clean	Unit Ve	Les I	Mertei Vat.
				¢oco	0.30	583	2	60,280	.00	22,237,
						-				-
		NEW YEAR			1					noi-
					1					-
-							54	100		-
						-		-		-
				Total					1	22,237.7
Tetal			+	Total Adjusted Meson	Yahr				-	21,350.0
-		-		I (b) PLANT		-		-		1,0
DARKED OF A SEATION				T (b) Factor	OF THEE PARTY	-			V-5-2	-
-	OWNER'S DECLARATION		quant sometimes	Harris contract and	0.000	T	ASSESSOR'S FINDING			Mers
	Number and Kine	Agreed Product (Greatity)	Value	Base Marker Vistor	198%.	-	Krid (C)	ranga.	Anna	Velo
				full-voluments:		COCK !	org - Z	5	390	1,850.
				let Along — or — or forwage .	9_~	1				-
				(b) Kers. in all	0 %					-
				(c) Kne. te						-
-			-	bracks (20b)	-G 4					
				Form Augustmans	-4 %	3				1 3
-		1			assan d			2.55		1
			76.00	5	6 %				Š.	
				Total					Tri san	1,950.0
Total			P	Adjustee Market Vida	и	SILIT-Y			ACT 10, 1, 2000	1,470.0
-		II L	AND (RESID	ENTIAL, COMMER	CIAL, IN	DUSTRI	AL, SPECIAL)	Europe Contract	ora etter	
	CWNE	RS DECLARATION	1	ASSESSORS FINDINGS						
	Kino	Stell	Volue	Mond	Are	a	Unit Values	Adjudne	mia	Market Valo
	13.4		28 / 194					-		
	-	Carlot Comment	-		in motors	L. W. C.	2110738		-	
_		- Commade			-	4	TEMP 10	No. 27	-	
			-							- 3
3-10	m-anar-al									
					elline el					
-	sylection a tource!	palitie solution infectories	kyrbiolists	Tgia					-	777
neteros	of patenting has belown every									



Cadastral Map - Lot No. 5156, PSU-186079, Portion (shaded portion)

LOT DATA COMPUTATION

INSTRUCTIONS:

- 1. Enter required data in the yellow colored cells.
- 2. Compare declared area with computed area for error checking.

Lot No.	=	5156
Owner	-	Pedro Corral
Cad Survey No.	**	CAD 723-D C-14
CM Quadrangle	=	13,13/ N 121,57/ E
Barrio	=	Yook
Mun / City	=	Buenavista
Province	=	Marinduque
Island	=	Marinduque
Geodetic Engr.	=	Romualdo P. Paz
Date Surveyed	=	0
Surv. Sym. & No.	=	723-D C-14
L.R.C. No.	=	not listed
Declared Area	=	14590.17

NO.OF CORNERS: 12

ERROR CHECKING:

DOUBLE AREA 29,180.35 AREA 14590.1774

ACCURACY STANDARDS:

L.E.C.	0.005565085
R.E.C.	106,773
ACC	1:110000

	COORDI	TECHNICAL DESCRIPTION						
STATIONS	NORTHINGS EASTINGS		DISTANCES	BEARINGS				
	ERROR CHECK		594.20	N/S	DEG	MIN	E/W	
BLLM 1	1,466,272.400	602,090.370	4802.59	S	34	33	E	
1	1,462,316.690	604,813.830	78.70	S	40	06	W	
2	1,482,256.490	604,763.140	69.76	8	75	65	E	
3	1,462,239.510	604,830.800	29.73	- 5	27	07	W	
4	1,482,213,050	604,817.250	104.57	N	82	10	W	
5	1,482,227.300	604,713.660	29.51	S	72	00	W	
6	1,462,218,180	604,685.590	56.84	N	38	18	W	
7	1,482,282.790	604,650.360	27.35	N	17	35	W	
8	1,482,288,860	604,642.100	23.49	N	80	37	E	
9	1,462,292,890	804,665.280	65.71	N	43	32	E	
10	1,462,340.330	804,710.540	102.20	S	79	27	E	
11	1,462,321.620	604,811.010	2.27	S	06	19	W	
12	1,462,319,360	604,810.760	4.07	S	48	59	E	

REMARKS	LAT	DEP	AREA	COMPUTA	For Plotting	
KEMARKS	LAI		LINE	DMD	DPA	ror riotting
	0.01	0.00				
	########	2723.67	BLUM 1-1	700000	Santa Harris	5156
1	-60.20	-50.69	1-2	60.20	3,051.54	604813.83,1482316.6
THE REAL PROPERTY.	-16.97	67.66	2-3	137.38	-9,295.13	604763.14,1462256.4
	-26.48	-13.55	3-4	180.82	2,450.11	604830.8,1462239.51
2120 471	14.25	-103.59	4-5	193.03	19,995.98	604817.25,1462213.0
CENTRAL PROPERTY.	-9.12	-28.07	5-6	187.90	5,274.35	604713.66,1462227.3
	44.61	-35.23	6-7	152.41	5,369.40	604685.59,1462218.1
	26.07	-8.26	7 - 8	81.73	875.09	604650 36,1462262.7
	3.83	23.18	8-9	51.83	-1,201.42	604642.1,1462288.86
	47.64	45.26	9 - 10	0.36	-16.29	604665.28,1462292.6
	-18.71	100.47	10 - 11	-28.57	2,870.43	604710.54,1462340.3
2757	-2.26	-0.25	11 - 12	-7.60	-1.90	604811.01,1462321.6
	-2.67	3.07	12 - 1	-2.67	8.20	604810.78.1482319.3





August 31, 2021

MEMORANDUM

TO

The Chief

EMS, MARINDUQUE

FROM

The Regional Director

EMB MIMAROPA REGION

SUBJECT :

LETTER-COMPLAINT FROM A CERTAIN MARITZ LUNA REGARDING THE ILLEGAL STRUCTURES/SQUATTERS

WITHIN THE 20 METER SHORELINE IN BARANGAY YOOK,

BUENAVISTA, MARINDUQUE

This has reference to a complaint received by this Office from a certain Maritz Luna regarding the illegal structures/squatters within the twenty (20) meters shoreline in Barangay Yook, Buenavista, Marinduque. Accordingly, the location is an area where the government does not allow the construction of any structures.

In this regard, you are hereby directed to conduct an inspection/investigation on the said area in coordination with the LGU of Buenavista and Office of the PENRO and determine if any laws under the mandate of this Office has been violated. Submit report to this Office, together with your categorical recommendations, five (5) days upon receipt hereof.

Attached on this Memorandum is a copy of the complaint received for your ready reference.

For strict compliance.

ATTY, MICHAEL DRAKE P. MATIAS

PENRO Compound, Brgy Saqui, Calajam City, Oriental Mindom
Regional Satellitz Offices 6° Floor DENR by the Bay Bildg., 1515 Rosas Hlvd., Emitz, Manila.
Office of the Regional Director: (92) 8536 9786; Administrative and Finance Divisions (92) 8536 9786
Environmental Management and Enforcement Division. (92) 8633 2587; Charance and Penvicting Division. (92) 8633 2587
Renceds Management Lini: (92) 8633 8900
E-mail Address and Enforcement Division (93) 8633 8900
Website: www.mintanoga.com/ph

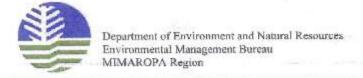


R4B-2021-009918

Copies of Memorandum dated 31, 2021 including the attached letter-complaint of Ms. Luna had been provided to the Office of the Municipal Assessor of Buenavista and LGU-Yook, Buenavista for their references.

Hegal Structures/Squatters within 20 Meter Shoreline The second of the

11





August 31, 2021

Ms. Maritz Luna Owner HACIENDA LUNA Buenavista, Marinduque maritzluna@outlook.com

Dear Ms. Luna,

This is to acknowledge receipt of your complaint, sent via e-mail, regarding the illegal structures/squatters within the twenty (20) meter shoreline in Yook, Buenavista, Marinduque near the Yook Elementary School.

Please be informed that the said complaint has already been coordinated with the Chief of the Environmental Management Services (EMS) – Marinduque and an inspection will be conducted the soonest possible time. Rest assured that your complaint is being taken very seriously and that you will be informed as soon as any developments related to this case will be available in order to resolve the issue at hand.

Should you have further queries, would like to discuss the complaint further or provide additional information, you may communicate with us through our official email address; embranaropa@emb.gov.ph.

Very truly yours,

ATTY, MICHAEL DRAKE P. MATIAS
Regional Director





Websitet www.mimoropa.amb.gov.pb