Public Scoping Report

Proposed Desalination Plant, Manager's Quarters with Laundry Area and Specialty Restaurant for The Lind Resort and Spa

Submitted to:



ENVIRONMENTAL MANAGEMENT BUREAU – MIMAROPA REGION Department of Environment and Natural Resources 6th Flr. DENR by the Bay Bldg., 1515 Roxas Blvd., Ermita, Manila

Submitted by

SCOTTLAND, INC. / THE LIND CORON

2F, The Spa Building, 80 E. Rodriguez Jr. Avenue, Libis, Quezon City

PROJECT FACT SHEET

Name of the Project	Proposed Desalination Plant, Manager's Quarters with Laundry Area and Specialty Restaurant for The Lind Resort and Spa	
Project Type	Desalination PlantWater Supply projects (without dam) with water source (e.g. infiltration gallery, etc.) and water treatment facilities including desalination, reverse osmosis (RO) under Category 3.1.3 of Annex A – EMB MC 2014-005Manager's Quarters with Laundry Area and Specialty RestaurantCategory B-2 for Resort and other tourism/leisure projects with 1,986.11 square meters (Documentary requirements and processing & deciding authority of EMB MC 2014-005)Increase in project size parameter or auxiliary component of the original project which will either not entail exceedance of coverage thresholds or EMP can still address impacts & risks arising from modification (Annex B-3 Decision Chart for 	
Location	Sitio Tandol/Lelebken, Barangay Bintuan, Coron, Palawan	
Area	1,986.11 square meters	
Proponent	Scottland Inc.	
Address	2F the Spa Building 80 Eulogio Rodriguez Jr. Ave, Bagumbayan, Quezon City, 1110 Metro Manila	
Authorized Representative	Ms. Daryl Lind Tan	
Project PreparersEnP. Kimberly Shane Recto, IPR4B – 024Rijel Yoly Pinlac, IPCO-513Czarina Isabelle Dolendo		
Contact Details	+63917 620 0246; kimshanrecto@gmail.com	

INTRODUCTION

Scottland Inc., has an ongoing construction for the development of its Resort Project in Sitio Tandol/Lelebken, Barangay Bintuan, Coron, Palawan with Environment Compliance Certificate Reference No. ECC-4B-1206-0084 issued on June 14, 2012 ("Annex A") and intends to install additional facilities, namely: Desalination Plant, Laundry and Manager's Quarters and Specialty Restaurant.

The main purpose of the construction of Desalination Plant, Laundry and Manager's Quarters and Specialty Restaurant are: 1) be an effective alternative source of potable water and deemed as beneficial in mitigating extensive groundwater pumping; 2) provide convenience of housing and utilities for the managing personnel to direct the overall administration and maintenance of the Resort; and 3) deliver the best food and experience to its customer, respectively.

One of the primary objectives of the project is to ensure a sustainable and reliable water supply for the resort. By establishing a desalination plant, the resort can convert seawater into freshwater, reducing its dependence on limited local water resources. This sustainable approach not only secures the resort's operations but also contributes to the conservation of the region's natural resources.

The construction of manager's quarters with a laundry area specifically caters to the needs of the resort's management and staff. On-site laundry facilities significantly enhance operational efficiency by allowing for quicker and more convenient handling of the resort's laundry requirements. This eliminates the need to outsource laundry services, thereby reducing costs and streamlining overall management processes.

The addition of a specialty restaurant as part of the project aims to enhance the guest experience at The Lind Resort and Spa. This restaurant will offer a diverse menu featuring fresh seafood and locally sourced ingredients, all in a picturesque beachfront setting. By expanding dining options, the resort strengthens its reputation as a premier destination, attracting more guests and ensuring higher guest satisfaction.

The proposed project also brings significant economic benefits to both the local and regional levels. Construction activities generate employment opportunities, benefiting the local workforce and contributing to the community's economic growth. Additionally, expanding the resort's facilities attracts more visitors, leading to increased tourism revenue, local business growth, and an overall boost to the economy.

At present, the proposed Desalination Plant and Laundry and Manager's Quarters have started its construction. However, it was put on hold due to the reason that these structures were not included in the Initial Environmental Examination checklist. Both structures are subjected to comply new Environmental Impact Assessment (this Project Description), thus, requires amendment to the existing ECC.

The project is classified as environmentally critical project (ECP) and requires Environmental Impact Assessment before the issuance of the Environmental Compliance Certificate (ECC). Any application into the EIS system requires compliance with specific stages of the Environmental Impact Assessment (EIA) process. This process has six sequential steps to include - Screening, Scoping, EIA Study and Report Preparation, EIA Review and Evaluation, Decision Making, and Post-ECC Monitoring, Validation, and Evaluation/Audit stage. The first five stages are all proponent-driven activities while the rest are under the control of DENR-EMB 4B MIMAROPA. The proposed project is now on the second stage of the process - Public Scoping.

The Information, Education and Communication (IEC) were conducted with the concerned stakeholders on **January 27-29**, **2023**. Among the stakeholders were LGU Officials, Government Offices, and Direct Impact Barangays. Social and Perception Surveys were also done with a total of 30 respondents to assess the socio-cultural, economic situation of the communities that are to be affected by the proposed project, particularly the Sitio Tandol and Lelebken in Barangay Bintuan, Coron Palawan. The proponent conducted a one-day Public Scoping on **June 15**, **2023** held at Barangay Bintuan Covered Court.

PRESENTATION OF STAKEHOLDERS

There are 60 participants that attended the Public Scoping in Barangay Bintuan in Coron, Palawan. The participants were representatives from Sitio Tandol and Lelebeken, Representatives from Barangay Bintuan, Local Government Unit of Coron, Sagip Coron, Hikari SSP Farm, institutions, representatives of Proponent and the EIA Preparer.

No.	Name of Participant	Designation	Organization	
1	Armie Mabella	Resident	Sitio Lelebken, Brgy. Bintuan	
2	Arnel Manonggol	Staff	Scottland Inc.	
3	Bernardo Bohol	Resident	Brgy. Bintuan Proper	
4	Bianca Roldan	EMS I	Environmental Management Bureau – 4B	
5	Chita B. Viajedor	Resident Sitio Lelebken, Brgy. Bintuan		
6	Cynthia Catubig	Resident	Sitio Lelebken, Brgy. Bintuan	
7	Chona T. Plaza	Resident	Sitio Lelebken, Brgy. Bintuan	
8	Daisy Villareal	Resident	Sitio Lelebken, Brgy. Bintuan	
9	Edro Daco	Staff	Municipal Planning Development Office	

Table 1. List of Participants in the Public Scoping

No.	Name of Participant	Designation	Organization	
10	Elmond Dela Cruz	Tanod	Brgy. Bintuan Proper	
11	Engr. John Bryan Amado	Construction Manager	Scottland Inc.	
12	Eric Dalisay	Representative	Hikari SSP Corporation	
13	Ginalyn Manuaday	Staff	Scottland Inc.	
14	Jacinto Bohol	Tanod	Brgy. Bintuan Proper	
15	Jackielyn Oblan	Resident	Sitio Lelebken, Brgy. Bintuan	
16	Jay Dela Rio	Scottland	Scottland Inc.	
17	Jeneffer E. Garraez	Representative	BUSI	
18	Jennifer R. Musni	Teacher	Bintuan Highschool	
19	Jhay Rose S. Learzara	Resident	Sitio Lelebken, Brgy. Bintuan	
20	Joanna Marin	EMS II	Environmental Management Bureau – 4B	
21	Jocelyn Ablar	Resident	Sitio Lelebken, Brgy. Bintuan	
22	Jocelyn D. Baldoy	Resident	Sitio Lelebken, Brgy. Bintuan	
23	Jomer Oblan	Staff	Scottland Inc.	
24	Jonald S. Lenasic	ENMO	Environmental Management Bureau – 4B	
25	Josefa O. Cadampog	Resident	Sitio Lelebken, Brgy. Bintuan	
26	Josie Felly Abaling	Resident	Sitio Lelebken, Brgy. Bintuan	
27	Karl A. R. Dammay	EMS II	Environmental Management Bureau – 4B	
28	Lea B. Legarda	Resident	Brgy. Bintuan Proper	
29	Lenie P. Lagrada	Resident	Brgy. Bintuan Proper	
30	Leo E. Gonzaga	PCO/SO2	HSSPC	
31	Lovelle M. Mortel	Representative	Momentum Construction & Development Corporation (MCDC)	
32	Lury o. Austria	Resident	Brgy. Bintuan Proper	
33	Ma. Barbara M. Abia	Resident	Brgy. Bintuan Proper	
34	Maria Susan D. Abella	Resident	Brgy. Bintuan Proper	

No.	Name of Participant	Designation	Organization	
35	Marissa M. Dela Cruz	Representative	Department of Education Coron	
36	Marites M. Cabagar	Resident	Brgy. Bintuan Proper	
37	Marlo Regino	Staff	Scottland Inc.	
38	Mary Chris B. Resurreccion	Resident	Brgy. Bintuan Proper	
39	Melanie Jabuen	Resident	Brgy. Bintuan Proper	
40	Melinda M. Libarra	Resident	Brgy. Bintuan Proper	
42	Merlyn Legrada	Resident	Brgy. Bintuan Proper	
43	Nenita B. Malalan	Resident	Sitio Lelebken, Brgy. Bintuan	
44	Nenita C. Garrais	Resident	Sitio Lelebken, Brgy. Bintuan	
45	Norlan D. Rodriguez	Resident	Sitio Lelebken, Brgy. Bintuan	
46	Oliver Garcellano	Representative	Momentum Construction & Development Corporation (MCDC)	
47	Pinky P. Gonzaga	PCO/SO2	HSSPC	
48	Ralph Virhel Birang	Planning Officer	Municipal Planning Development Office	
49	Randell B. Delos Reyes	Representative	Momentum Construction & Development Corporation (MCDC)	
50	Recto O. Rinon Jr.	Resident	Brgy. Bintuan Proper	
51	Reyselle V. Abaca	Resident	Brgy. Bintuan Proper	
52	Rodolfo Avellanosa	Resident	Sitio Lelebken, Brgy. Bintuan	
53	Rodolfo R. Casidares	Representative	Sagip Coron	
54	Roel Hernalin	Representative	Hikari SSP Corporation	
55	Rosalinda Avellanosa	Resident	Sitio Lelebken, Brgy. Bintuan	
56	Susan May Avellanosa	Resident	Sitio Lelebken, Brgy. Bintuan	
57	Vanessa A. Caabas	Representative	Sagip Coron	
58	Veneranda A. Cabundac	Resident	Sitio Lelebken, Brgy. Bintuan	
59	Virginia M. Paranque	Resident	Sitio Lelebken, Brgy. Bintuan	
60	Willsone Ray Anoso	Engineer II	Environmental Management Bureau – 4B	

SUMMARY OF PUBLIC SCOPING

The public scoping session commenced at 9:30 A.M. and concluded at 11:50 A.M. Present at the event were representatives from the Barangay, Local Government Unit (LGU) as well as National Government Agencies (NGAs).

The initial segment of the activity encompassed Participant Registration and Preliminary proceedings. Engr. John Amado, the Construction Manager of Scottland Inc. and the Representative from the Proponent, extended a warm welcome to the attendees and recognized various organizations and offices, including representatives from the LGU Community, NGAs, and non-governmental organizations. He formally started the public scoping session by delivering a welcome message and outlining the purpose of the activity. Emphasizing the significance of active participation, he urged all attendees to voice their issues and concerns regarding the proposed project.



Figure 1. Highlights during the Public Scoping Activity on June 15, 2023 at Brgy. Bintuan, Coron, Palawan

The subsequent segment of the activity entailed the stakeholders being presented with information regarding the Environmental Impact Assessment (EIA) Process and an overview of the project. Mr. Willsone Ray Anoso commenced the presentation by explaining the EIA process required to obtain an Environmental Compliance Certificate (ECC). He emphasized that the ECC does not grant authorization for project operation but serves as a planning tool to guide project development.

During his presentation, he highlighted the primary objective behind subjecting the proposed project to the public scoping process. This step, he clarified, is crucial for identifying stakeholders' concerns and issues related to the potential positive and

negative effects of the project on the land, water, air, and the people residing in both direct and indirect impact areas. Mr. Anoso's presentation covered various aspects, ranging from project screening to environmental impact monitoring and evaluation. He also reminded the participants that the public scoping was merely the initial stage of the proponent's application process, as per DENR Administrative Order No. 2003-30.

Following the EIA Process presentation, EnP. Kimberly Shane Recto, proceeded to provide an overview of the proposed project. She emphasized that the purpose of the consultation was to acquaint the stakeholders with the project and actively involve them in the process by sharing any issues, concerns, comments, suggestions, and recommendations that could be considered during the EIA study. This aligns with the provisions outlined in PD 1586 and DAO 2003-30. The key contents of her presentation included the following:

- **Basic Project Information**: An overview of the fundamental details of the proposed project, which included relevant background information.
- **Project Description**: Detailed explanation of the project, highlighting its objectives, scope, and intended outcomes. This section provided a comprehensive understanding of the project's purpose and functionality.
- **Project Components and Technology Options:** Discussion of the various components that constitute the project and explored the available technology options that would be employed. This portion aimed to give stakeholders insights into the project's infrastructure and technological aspects.
- Summary of Key Environmental Aspects and Impacts: Summary of the primary environmental aspects and potential impacts associated with the proposed project. This included a discussion on how the project might affect the environment, such as its impact on land, water, air quality, and other ecological factors.
- **Project Duration:** Information on the expected timeline and duration of the project. This helped stakeholders understand the projected timeframe for project completion and its subsequent phases.
- Information, Education, and Communication (IEC) and Perception Survey: Highlights the importance of information dissemination, education, and communication and presentation of perception survey results.

The third segment of the event entailed an open forum, which was efficiently facilitated and moderated by Ms. Bianca Roldan from the Environmental Management Bureau – Region 4B MIMAROPA. A comprehensive summary of the issues and concerns raised by the stakeholders, along with the proponent's responses, is provided in Table__.



Figure 2. Participation of Stakeholders during the Open Forum Segment of the Public Scoping Activity

Engr. Melvin Velasco, the representative of the proponent, formally concluded the program. He expressed appreciation for the active participation of the stakeholders and took the opportunity to remind everyone that the public scoping serves as merely the initial step in the extensive process of the proponent's Environmental Impact Statement (EIS) application.

Table 2. Summary of Issues and Concerns raised during the Public Scoping Activity

Stakeholder	Comments/Issues/Suggestions	Proponent's Response
	Could you please provide more	
	information?	
	Where will the intake for the desalination	The intake for the desalination plant will be
	plant be located? Will it be at a subsurface	situated in the deeper portion of the sea,
	level or in the deep portion of the sea?	approximately 25 meters away from the shoreline.
	What would be the approximate depth in meters?	
	According to studies, it is recommended to direct the outflow of the desalination plant	Certainly, there is no issue with providing the data.
	away from coral reefs and areas inhabited	Additionally, both the intake and outflow will be
	by marine animals. This is because the	strategically located in the deepest area adjacent
	concentration of the outflow can potentially	to the property, ensuring a distance from coral
	impact the salinity levels of the surrounding	reefs and shells. This decision aligns with the site
	water, leading to fluctuations. In this	development plan, which aims to keep the
	regard, would it be possible for you to	desalination plant away from sensitive ecological
	provide us with relevant data regarding the	areas.
	outflow's concentration?	
Eric Dalisay	Why have structures already been	The Lind Resort and Spa already possesses an
Representative,	constructed when an Environmental	Environmental Compliance Certificate (ECC),
Hikari SSP Corporation	Compliance Certificate (ECC) is required	which includes the approved structures as part of
	prior to the start of the project?	its expansion. However, the Department of
		Environment and Natural Resources -
		Environmental Management Bureau (DENR-EMB)
		has conducted an investigation and discovered
		that the names of the structures mentioned in the
		ECC differ from their actual names. Therefore, it is

Stakeholder	Comments/Issues/Suggestions	Proponent's Response
		necessary for us to be more specific in naming the structures.
		For instance, in the ECC, the desalination plant was referred to as the "filter and pump room," based on the engineering concept. Moreover, the document mentions a manager's quarters, but it should be correctly identified as staff quarters.
		Furthermore, the proposed restaurant was not included in the prior ECC.
		The main concern raised by the EMB is the inconsistency in naming the structures, which needs to be addressed.
	Is there a centralized water treatment system in place specifically for the Specialty Restaurant?	5
Rodolfo R. Casidares Representative,	During the inter-agency meeting that took place in Coron on June 23, 2022, one of	
Sagip Coron	the agenda items focused on the situation involving Scottland Inc. A thorough validation process was conducted on the relevant documents during the meeting.	to the question. She confirmed that a violation

Stakeholder	Comments/Issues/Suggestions	Proponent's Response
	Upon investigation by the Environmental Management Bureau (EMB), a discrepancy was discovered between the	not originally included in the ECC. Scottland Inc has already paid the imposed penalty for this violation.
	Special Use Permit (SEP) Clearance and the Environmental Compliance Certificate (ECC). The SEP Clearance indicated a designated land area of 5 hectares for development, while the ECC stated a	Currently, the requirement for Scottland Inc is to amend their ECC. The process for amending the ECC involves conducting a public scoping to include the structures under construction.
	larger land area of 16 hectares. The EMB has emphasized that the accurate land area to be followed should be the 5 hectares specified in the SEP Clearance.	Regarding the concern about the SEP Clearance, it is suggested that the Palawan Council for Sustainable Development (PCSD) provide a more accurate response. However, records will be checked and validated to ensure the provision of
	Despite this discrepancy and violation, it is unclear why Scottland has been allowed to continue its operation.	precise answers to the related questions.
Cynthia Catubig <i>Resident</i> <i>Sitio Lelebken, Bintuan</i>	As mentioned in the presentation, it is acknowledged that the desalination plant may contribute to air and water pollution, which can have negative effects on the environment as well as the residents in the	Regarding pollution, Scottland Inc. has developed comprehensive measures to address various types of pollution, including water, air, and hazardous waste.
	surrounding area. What approach will Scotland take to tackle this pollution issue?	Scotland has implemented advanced infrastructure such as Sewage Treatment Plants (STP) and desalination plant to manage water pollution. The resort ensures that no untreated water is discharged, and the majority of treated

Stakeholder	Comments/Issues/Suggestions	Proponent's Response
		water is utilized for landscaping and gardening
		purposes, ergo minimizing water discharge.
		In terms of air pollution, the resort's main source is the genset, which is equipped with an air pollution control facility. This facility is included in the Environmental Management Plan (EMP) and closely monitored by the Environmental Management Bureau (EMB) to ensure compliance with air quality regulations.
		Regarding hazardous waste, the resort has implemented strict protocols to minimize the generation of waste that could potentially harm the environment. Consequently, the impact of hazardous waste on the surrounding areas is expected to be minimal or negligible.
		Due to its significant distance from residential areas, the site ensures that the impact of air pollution is kept to a minimum. Additionally, preventive measures such as regular soil sprinkling are employed during construction activities to mitigate dust generation.
Ralph Virhel Birang	Is the additional structures have zoning	<u> </u>
Planning Officer	permit/clearnce? Is 40 meters eastement	• •

Stakeholder	Comments/Issues/Suggestions	Proponent's Response
Municipal Planning Development Office	considered in the contruction of desalination plant?	
Nenita C. Garrais Resident Sitio Lelebken, Brgy. Bintuan	After the permit is issued, which government authority will be responsible for monitoring all facilities, including the treatment plant, in the event of any issue?	Mr. Karl Dammay from EMB Coron provided the answer to the question. The Environmental Management Bureau (EMB) Coron conducts annual visits to the site, along with other agencies such as PCSD, LGU, and CENRO. The Environmental Compliance Certificate (ECC) is monitored on a yearly basis. However, if there are concerns raised by residents and reported to the EMB office, regular visits to the site are conducted to ensure compliance. It is important to note that permits have an expiration date and are visited yearly. In addition, the monitoring process also encompasses verifying whether Scotland implements and addresses all the mitigation measures outlined in their Environmental Management Plan.
Roel Hernalin Representative, Hikari SSP Corporation	Is there existing baseline data available prior to the operation of the Sewage Treatment Plant (STP)?	After conducting the environmental assessment, the data be provided and presented during the public hearing.

PROPOSED DESIGN OF PUBLIC CONSULTATION

Public consultation plays a critical role in collecting input and feedback from the public to consider during the decision-making process. It acknowledges that the public possesses the ability to comprehend complex issues, while decision-makers may not necessarily be subject matter experts.

By allowing the community and other stakeholders to participate in the process, an organization demonstrates its commitment to effective management of its responsibilities and transparent communication of environmental stewardship. This fosters respect and trust from authorities and stakeholders, paving the way for permit and license applications. From the perspective of stakeholders, participation in the process provides an opportunity to raise concerns regarding potential adverse impacts that should be avoided or mitigated, ultimately improving their quality of life.

Effective and fair engagement with stakeholders facilitates the identification of key concerns, potential solutions, and the inclusion of relevant local or traditional knowledge. This ensures that environmental considerations are thoroughly addressed during the planning, design, and decision-making stages of proposals that may significantly impact the environment. The ultimate goal is to minimize any potential negative effects associated with a proposal or activity.

To ensure best practices in public consultation within the Environmental Assessment (EA) process, the proponent will adhere to established guidelines such as the World Bank's "Public Consultation in the EA Process: A Strategic Approach" and DEAT's (2002) "Stakeholder Engagement." These resources offer strategic guidance on effectively planning, implementing, and monitoring public consultation, with a focus on enhancing project sustainability and safeguarding the interests of affected communities, particularly those who are economically disadvantaged or vulnerable.

The proponent of the project integrates the essential components of effective and strategic public consultation within the Environmental Impact Assessment (EIA) process. This includes the following key elements:

- **Proactive Planning**: The proponent engages in forward planning by developing a schedule and allocating sufficient resources for community engagement. A Stakeholder Engagement Plan is prepared to guide the consultation activities throughout the main EIA studies phase. This plan helps streamline the process, save time, reduce costs, and manage stakeholders' expectations effectively.
- **Key Questions and Strategic Reasons**: The Stakeholder Engagement Plan addresses several key questions to provide a clear direction for the consultation process. These questions include determining the strategic reasons for

engaging stakeholders at this stage, identifying the relevant stakeholders to be consulted, prioritizing the key issues, determining the most effective communication methods, assigning responsibilities within the company, considering other engagement activities within the proposed timeframe, and establishing how results will be captured, tracked, reported, and disseminated.

• **Development of an Engagement Plan**: It is essential to formulate an Engagement Plan that outlines strategies, resources, and timelines. This plan ensures that the consultation objectives are successfully achieved. The nature, scale, and frequency of engagement activities should be commensurate with the level of risks and potential impacts associated with the project.

By incorporating these elements, the proponent can effectively engage with stakeholders, address concerns, and ensure that the consultation process aligns with project requirements and regulatory standards.

ANNEX I : ATTENDANCE SHEET

PUBLIC SCOPING FOR THE PROPOSED DESALINATION PLANT, MANAGER'S QUARTERS WITH LAUNDRY AREA AND SPECIALTY RESTAURANT FOR THE LIND RESPORT AND SPA OF SCOTTLAND INC.

June 15, 2023 Bintuan Covered Court, Barangay Bintuan, Municipality of Coron

	y'			
NAME	OFFICE/DESIGNATION	CONTACT NUMBER	EMAIL ADDRESS	SIGNATURE
MAA JAD Rola Fão	SCOTTAND	0997 500 8910	ralph py dlp @ i cloud.com	- Hop-
JENTER OBVAN	SCOTTLAND	09352084298		And
manus hecino	s contland	09600905587		Arr
ANNEL MANONGGOL	scott land	09477144675		ZA?
Ralo-feo Dvillens	LELEBQUER	The Barrensen Mark		tta
LURY O. Austria	BINGUAN	09757823947		Anth
PMIK/ P. GONZAGA	-HSSPC- PCO SO2	09957856606	Pnxpal@gmail.com	S fe-
LED E. GOMZAGA	-HSS PC - Sety. Ofer			Aprileo O
LEA B. LAGRADA	PROPER			Glograda
Jocelyn D. Baldry	f ebegun	09979420701		Bary
meinen M. Libaria	Proper	0906 1458664		non ()
LENIE P. LAGRADA	PROPER	,		Apogeoda
SKIN JOHN BMAN AM 1000	Scottukno	09985425116		- A
Sinalyn Manunday	Sco Hland	09461655634		Horrey .
POEL HERNALIM	HTRARI	0966760994		plaring
Epic DAUSA-1	HIGARI			" hely

ATTENDANCE SHEET

June 15, 2023 Bintuan Covered Court, Barangay Bintuan, Municipality of Coron

ATTENDANCE SHEET

NAME	OFFICE/DESIGNATION	CONTACT NUMBER	EMAIL ADDRESS	SIGNATURE
BILANCA KOUDAN	EMB 4B/EMS 1	09954274037	Stancachinisti anne - vol dan	Ceinb-gor.ph R
YDAWNA MARIN	EMB 48/ EMS 11	0930 037 2946	joannamariz_marinacum	gov, de stomani
WILLSONE RAY ANOSO	EMB 4B /ENGR 1	09015079980	willsonerop-chose @ ent	1 40 00
KARL N.R. DAMMAY	EMB 48 / EMS 11	0913 500 5803	kad - demmay & emb. gov. ph	Jeptag
JONALD S. LENASIL	EMB 48 ENMD		Jon Pild _ lenasice emb gov., r	// -
MARISSA M. DE LA CRA	DEptd	69459600164		Suchaz
Virginia M. Parany a	e la			1 par any une
merten I. Lagrod		0936 683 5371		magrade
Vinenando A. Cabodre		09675079989		Acubidance
Chita & Viajedor		09650382464		Moniagedon
Ma. Barbarg M.Abia	,	09068408983		pomphi
Ralph Virkel Birang	MPDO P.O'	098121725/2		
PDRO DALO	MPDO STAFF	0970 236 9000		
Dente C. Garrag	F			Karrae
Norlan D. Rodriguez	Resident	09301768560		Sinlor
CHONA 7. PLAZA	Resident			(Apr)

June 15, 2023 Bintuan Covered Court, Barangay Bintuan, Municipality of Coron

ATTENDANCE SHEET

NAME	OFFICE/DESIGNATION	CONTACT NUMBER	EMAIL ADDRESS	SIGNATURE
RUDOLFO & CADAN	the SAGIT CENTRI	09179579108		AL-
Vanessa A. Cadoa	Sactip (GROP	09267270948	Vanescacadores Cychonco	NCabay
RECTO O. KISON JR.	DEPEd	09266310338	rectorvinonadeped gov. ph	Chicloful
Jonald J. Cerain	ENB	091722419425	Jonald levere ins. su	ph. LAS
train fore & Leargern	BNS	09533376881		tray for s krangera
Daisy villared				Antagano
Maria Susan D. Abala				M. P. H.
JENPIPER R. MUSNI	TEACHER /BHS	0A163280321		Grineri
REYJELE V. ABACA	Resident	09354539453		p-ab meet
JENEPPER E. GARRAEZ	BVSI	09979420763		A
RANDELL P. DELOS REA	ACTIC	09771077457		THE
LOVELLE M. MORTER	MCDC	09/78944/878	tovelle. mortel agnail c	m Amb in hal
OLIVER CAROELAN	U W.C.DC	09175718968	ogiogarcellaus Syghos.	im deelhar al
Elmoted pel. Creeze	THINOD .	6		Ed
15C/11/TO - 150HAL	TANOD.	09561170514~		-1-Boffer
Armie Mabella				Bunlech

June 15, 2023 Bintuan Covered Court, Barangay Bintuan, Municipality of Coron

ATTENDANCE SHEET

NAME	OFFICE/DESIGNATION	CONTACT NUMBER	EMAIL ADDRESS	SIGNATURE
Jocetyn dola	So c telebhen	09555228684		1. on
Jasofa O. Cadampog	Sitio: Lelebken	09355 191 70 9	lactoradampag @ girail. com	Jeandampees
Jackielyn Oblan	sitio Lelebken	09979220471	1000	Coleta .
Susan May Avellanosa	11 11	09634922315	Bintuan	Afre ano Su
tosalinda Avellanosa	11 11	095665700	Buntuan	koawnela
Josie Felly Abaling	11 11	09363128323	bintuan	Joefily abaling
Konita R Matalan	11 11		Bintuan	N Matulan I
an feither taking				
8				

June 15, 2023 Bintuan Covered Court, Barangay Bintuan, Municipality of Coron

ATTENDANCE SHEET

NAME	OFFICE/DESIGNATION	CONTACT NUMBER	EMAIL ADDRESS	SIGNATURE
Manifes m. caboar	BNS			my/
Melanro Jaburn	Resident	091634473422		m
Many cris B. Resupercion	he sident			Shar.
	Kendent	69664358113 09659049881		Areneplastes
ARACEL J. CATUBIC BOHOL DERNHAND	Resident	09659049881		SI
			×	
	1			
	/			

ANNEX II: DULY RECEIVED INVITATION LETTERS



Department of Environment and Natural Resources Environmental Management Bureau MIMAROPA Region

May 31, 2023

HON. LARRY BACONES PE Chairman BARANGAY BINTUAN Coron, Palawan

SUBJECT:

REQUEST FOR PUBLIC SCOPING FOR THE PROPOSED DESALINATION PLANT, MANAGER'S QUARTERS WITH LAUNDRY AREA AND SPECIALTY RESTAURANT FOR THE LIND RESPORT AND SPA OF SCOTTLAND INC.

Dear Chairman Pe:

We are pleased to invite you to attend the Public Scoping for the Proposed Desalination Plant, Manager's Quarters with Laundry Area and Specialty Restaurant for The Lind Resort and Spa ("Project") to be located at *Sitio Tandol/Lelebken*, *Barangay Bintuan*, *Coron*, *Palawan*. The said activity is scheduled on:

DATE/TIME	VENUE	
15 June 2023 (Thursday) / 9:00 AM (Registration starts at 8:30 AM)	Barangay Bintuan Covered Court	

We would appreciate it very much if you could encourage the active participation of all your Barangay Council Members and sectoral leaders, including but not limited to the following:

- 1. Barangay Environment Officer
- 2. Barangay Health Worker
- 3. Barangay Social Development Worker
- 4. Representatives from the Senior Citizens' Association, Women's Association, Fishermen's Association and other concerned NGOs
- 5. Residents of Barangay Bintuan (Sitio Lelebken)
- 6. Other interested parties

The public scoping is an early stage in the Environmental Impact Assessment Process where the proponent aims to provide an overview of the proposed project, proposed action, gather issues and concerns, and other relevant information to provide the scope of work and terms of reference for the preparation of Environmental Impact Statement.

A copy of the Project Description for Scoping is downloadable at the EMB Region IV-B MIMAROPA website: <u>http://mimaropa.emb.gov.ph (kindly access the Notice of Public Scoping link found at the lower-right portion of our website)</u>.

For more information about the EIS system and EIA process, please visit the **Provincial Environmental Management Unit (PEMU) Palawan Office** at PENRO Compound, Brgy. Sta. Monica, Puerto Princesa City or email us at <u>embmimaropa@emb.gov.ph</u> and contact us at (02) 8633 2587.

Thank you and we look forward to your active participation.

BANK ; CHAY RESERCE BHa



Sincerely.





PENRO Compound, Brgy. Suqui, Calapan City, Oriental Mindoro Regional Satellite Office: 6th Floor DENR by the Bay Bidg., 1515 Roxas Blvd., Emita, Manila Office of the Regional Director: (02) 8536 9786; Finance and Administrative Division: (02) 8536 9786; Environmental Management and Enforcement Division: (02) 8633 2587;





Department of Environment and Natural Resources Environmental Management Bureau MIMAROPA Region

May 31, 2023

Representative Sable coron

SUBJECT:

REQUEST FOR PUBLIC SCOPING FOR THE PROPOSED DESALINATION PLANT, MANAGER'S QUARTERS WITH LAUNDRY AREA AND SPECIALTY RESTAURANT FOR THE LIND RESPORT AND SPA OF SCOTTLAND INC.

Dear Sir/Madame:

We are pleased to invite you to attend the Public Scoping for the Proposed Desalination Plant, Manager's Quarters with Laundry Area and Specialty Restaurant for The Lind Resort and Spa ("Project") to be located at *Sitio Tandol/Lelebken, Barangay Bintuan, Coron, Palawan*. The said activity is scheduled on:

DATE/TIME	VENUE
15 June 2023 (Thursday) / 9:00 AM	Barangay Bintuan Covered Court
(Registration starts at 8:30 AM)	Barangay Bintuan Covered Court

We would appreciate it very much if you could encourage the active participation of your authorized personnel representative and manager.

The public scoping is an early stage in the Environmental Impact Assessment Process where the proponent aims to provide an overview of the proposed project, proposed action, gather issues and concerns, and other relevant information to provide the scope of work and terms of reference for the preparation of Environmental Impact Statement.

A copy of the Project Description for Scoping is downloadable at the EMB Region IV-B MIMAROPA website: <u>http://mimaropa.emb.gov.ph (kindly access the Notice of Public Scoping link found at the lower-right portion of our website)</u>.

For more information about the EIS system and EIA process, please visit the **Provincial Environmental Management Unit (PEMU) Palawan Office** at PENRO Compound, Brgy. Sta. Monica, Puerto Princesa City or email us at <u>embmimaropa@emb.gov.ph</u> and contact us at (02) 8633 2587.

Thank you and we look forward to your active participation.

06-15-2

Sincerely,

JOE AMJ **I. SALINO** Regiona Director



PENRO Comprend, Brgy. Suqui, Calapan City, Oriental Mindoro Regional Satellite Office: 6th Floor DENR by the Bay Bldg., 1515 Roxas Blvd., Ermita, Manila Office of the Regional Director: (02) 8536 9786; Finance and Administrative Division: (02) 8536 9786; Environmental Management and Enforcement Division: (02) 8532 587;





Department of Environment and Natural Resources Environmental Management Bureau MIMAROPA Region

May 31, 2023

PRES. LOVEL LOSAÑES Owner/President HIKARI PEARL FARM INC. Barangay Bintuan, Coron Palawan

SUBJECT:

REQUEST FOR PUBLIC SCOPING FOR THE PROPOSED DESALINATION PLANT, MANAGER'S QUARTERS WITH LAUNDRY AREA AND SPECIALTY RESTAURANT FOR THE LIND RESPORT AND SPA OF SCOTTLAND INC.

Dear Mayor Reyes:

We are pleased to invite you to attend the Public Scoping for the Proposed Desalination Plant, Manager's Quarters with Laundry Area and Specialty Restaurant for The Lind Resort and Spa ("Project") to be located at *Sitio Tandol/Lelebken, Barangay Bintuan, Coron, Palawan*. The said activity is scheduled on:

DATE/TIME	VENUE	
15 June 2023 (Thursday) / 9:00 AM (Registration starts at 8:30 AM)	Barangay Bintuan Covered Court	

We would appreciate it very much if you could encourage the active participation of your authorized personnel representative and manager.

The public scoping is an early stage in the Environmental Impact Assessment Process where the proponent aims to provide an overview of the proposed project, proposed action, gather issues and concerns, and other relevant information to provide the scope of work and terms of reference for the preparation of Environmental Impact Statement.

A copy of the Project Description for Scoping is downloadable at the EMB Region IV-B MIMAROPA website: <u>http://mimaropa.emb.gov.ph (kindly access the Notice of Public Scoping link found at the lower-right portion of our website)</u>.

For more information about the EIS system and EIA process, please visit the **Provincial Environmental Management Unit (PEMU) Palawan Office** at PENRO Compound, Brgy. Sta. Monica, Puerto Princesa City or email us at <u>embmimaropa@emb.gov.ph</u> and contact us at (02) 8633 2587.

Thank you and we look forward to your active participation.

Sincerely,

JOE AMI M. SALINO Regional Director



PENRO Compound, Brgy. Suqui, Calapan City, Oriental Mindoro Regional Satellite Office: 6th Floor DENR by the Bay Bidg., 1515 Roxas Blvd, Ermita, Manila Office of the Regional Director; (02) 8536 9786; Finance and Administrative Division: (02) 8536 9786; Environmental Management and Enforcement Division (02) 8633 2587⁻





Department of Environment and Natural Resources Environmental Management Bureau MIMAROPA Region

May 31, 2023

HON. MARIO T. REYES

Mayor MUNICIPALITY OF CORON Barangay Poblacion 2, Coron Palawan

SUBJECT:

REQUEST FOR PUBLIC SCOPING FOR THE PROPOSED DESALINATION PLANT, MANAGER'S QUARTERS WITH LAUNDRY AREA AND SPECIALTY RESTAURANT FOR THE LIND RESPORT AND SPA OF SCOTTLAND INC.

Dear Mayor Reyes:

We are pleased to invite you to attend the Public Scoping for the Proposed Desalination Plant, Manager's Quarters with Laundry Area and Specialty Restaurant for The Lind Resort and Spa ("Project") to be located at *Sitio Tandol/Lelebken, Barangay Bintuan, Coron, Palawan*. The said activity is scheduled on:

DATE/TIME	VENUE	
15 June 2023 (Thursday) / 9:00 AM (Registration starts at 8:30 AM)	Barangay Bintuan Covered Court	

We would appreciate it very much if you could encourage the active participation of all your Barangay Council Members and sectoral leaders, including but not limited to the following:

- 1. Municipal Vice Mayor
- 2. Municipal Councilor/ Chairman on Environment and Natural Resources
- 3. Municipal Planning and Development Office Coordinator/Zoning Officer
- 4. Municipal Health Doctor

The public scoping is an early stage in the Environmental Impact Assessment Process where the proponent aims to provide an overview of the proposed project, proposed action, gather issues and concerns, and other relevant information to provide the scope of work and terms of reference for the preparation of Environmental Impact Statement.

A copy of the Project Description for Scoping is downloadable at the EMB Region IV-B MIMAROPA website: <u>http://mimaropa.emb.gov.ph (kindly access the Notice of Public Scoping link found at the lower-right portion of our website)</u>.

For more information about the EIS system and EIA process, please visit the **Provincial Environmental Management Unit (PEMU) Palawan Office** at PENRO Compound, Brgy. Sta. Monica, Puerto Princesa City or email us at <u>embmimaropa@emb.gov.ph</u> and contact us at (02) 8633 2587.

Thank you and we look forward to your active participation.

Sincerely,

received by's

JOE AMI M. SALINO Regional Director



PENRO Compound, Brgy. Suqui, Calapan City, Oriental Mindoro Regional Satellite Office: 6th Floor DENR by the Bay Bldg., 1515 Roxas Blvd., Ermita, Manila Office of the Regional Director: (02) 8536 9786; Finance and Administrative Division: (02) 8536 9786; Environmental Management and Enforcement Division: (02) 8633 2587;

ANNEX III : PRESENTATION MATERIAL

PUBLIC SCOPING

Proposed Desalination Plant, Manager's Quarters with Laundry Area and Specialty Restaurant for The Lind Resort and Spa

PROGRAM

Time	Program	Resource Person
8:00 AM - 8:30 AM	Registration	
9:00 AM -9:30 AM	Preliminaries Opening Prayer, Acknowledgment of Participants	Proponent/Lind Representative
9:30 AM -9:45 AM	Opening Remarks	Proponent/LGU Representative
9:45 AM -10:15 AM	Overview of Philippine Environmental Impact Assessment (EIA) System	EMB Representative
10:15 AM - 11:00 AM	Presentation	EIA Preparer: Rijel Yoly Pinlac
11:00 AM -12:00 Noon	Open Forum	a forten
12:00 Noon	End of the Public Scoping	

OUTLINE OF PRESENTATION

Basic Project Information

Project Description

Project Components and Technology Options

Summary of Key Environmental Aspects and Impacts

Project Duration

IEC and Perception Survey

BASIC PROJECT INFORMATION

N

Name of the Project	Proposed Desalination Plant, Manager's Quarters with Laundry Area and Specialty Restaurant for The Lind Resort and Spa
Project Type	Water Supply Project and Resort and other tourism/leisure projects
Location	Sitio Tandol/Lelebken, Barangay Bintuan, Coron, Palawan
Project Size /Area	1,986.11 square meters
Proponent's Name	Scottland Inc.
Company Representative/ Position	Ms. Daryl Lind Tan / Representative

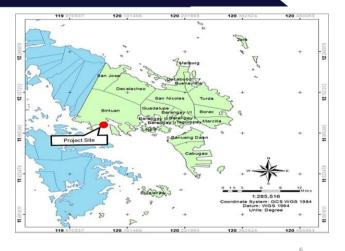



PROJECT LOCATION AND AREA

N

The Proposed Desalination Plant, Manager's Quarters and Specialty Restaurant is to be sited in an aggregate land area of 1,986.11 square meters (sq.m.) lot within Scottland Inc.'s existing lot complex located at Sitio Tandol, Barangay Bintuan, Coron, Palawan.

It lies within the geographical coordinates of 11°59'54.49"N and 120°02'48.95"E.





PROJECT RATIONALE

The proposed project for The Lind Resort and Spa aims to overcome limited freshwater availability and improve sustainability. The desalination plant provides a reliable water supply by converting seawater into freshwater, reducing reliance on local sources. On-site facilities for managers and laundry enhance efficiency, while the specialty restaurant enhances the guest experience and attracts more visitors.

The project also brings economic benefits through employment opportunities and increased tourism revenue.

OBJECTIVES

The proposed project at The Lind Resort and Spa aims to enhance sustainability, operational efficiency, and the guest experience.

The specific objectives are to **improve** existing facilities, **support** tourism development in Barangay Bintuan, and **uplift** the socio-economic conditions of the local community through job creation.

PROJECT SIZE AND COMPONENTS

The desalination plant has a total area of 384.51 square meters.

Components	Area (sq.m.)
Desalination Plant	
1. Rainwater Tank	114.9
2. Potable Tank	112.65
3. Raw Water Tank	38.02
4. Non-Potable Tank	58.23
5. Transfer Pump Room	38.07
6. Walkway (Stair Inclusive)	22.64
	TOTAL 384.51

PROJECT SIZE AND COMPONENTS

Components	Area (sq.m.)
Lower Ground Floor Plan	191.9
(Manager's Quarter)	
Ground Floor Plan (Laundry)	432.62
Second Floor Plan (Manager's	529.48
Quarter)	
Roof Deck	580.23
ΤΟΤΑΙ	2,118.74

The laundry and manager's quarter building has total area of 2,118.74 square meters that will consist of manager's quarters, male and female dormitory, toilet, porch, store room, sorting/receiving and folding area, housekeeping office, laundry office, and laundry area.

PROJECT SIZE AND COMPONENTS



0	Area
Components	(sq.m.)
Specialty Restaurant	609.354
	TOTAL 609.354

This specialty restaurant will offer international cuisine and serves fresh seafood delicacies and likewise the restaurant can be used as resting area.

12

PROJECT SIZE AND COMPONENTS



Commonante	Area					
Components	(sq.m.)					
Specialty Restaurant	609.354					
	TOTAL 609.354					
- 	···· •• · · · ·					
This specialty restaurant v	Mill offer international					

N

12

cuisine and serves fresh seafood delicacies and likewise the restaurant can be used as resting area.

PROCESS TECHNOLOGY / UTILITIES

Building Construction

Particular	Description
Electrical System	all electrical installations shall conform to specifications of Busuanga Island
Installation	Electric Cooperative, Inc (BISELCO)
Mechanical System	All mechanical works for the proposed project will be executed in strict
Installation	compliance with the Philippine Mechanical Engineering Code, 1984 Edition
Construction Materials	The proposed Expansion Project of The Lind Resort and Spa will prioritize the use of locally sourced construction materials

RESOURCE UTILIZATION

The propose project will source out its water requirement from existing water system in the affected local government units. meanwhile, power for the temporary facilities is expected to be sourced from Busuanga Island Electric Cooperative, Inc.

Generators will also be used to power construction sites far from the BISELCO power lines. No other alternatives were considered for water and power resources.

SUMMARY OF KEY ENVIRONMENTAL ASPECTS AND IMPACTS

Environmental Aspects	Significant Impacts	Control Measures
Pre-Construction and C	onstruction	
Land ·	Generation of sewage and solid waste	 Provide portable toilets for workers; Provide garbage bins in strategic locations; Implementation of waste segregation and reuse/recycle the recyclables; and Proper disposal of non-recyclable wastes through a DENR accredited contractor.

SUMMARY OF KEY ENVIRONMENTAL ASPECTS AND IMPACTS

Environmental Aspects	Significant Impacts	Control Measures
Pre-Construction and	Construction	
Water	 Pollution of ground and surface water by oil spills in construction sites Sedimentation and turbidity of nearest body of water 	 Avoidance and proper disposal of used oils from construction equipment and heavy machineries Practice strict implementation of proper solid and hazardous waste management Install silt and erosion control facilities in every construction area prior to the commencement of any construction activities

N

N

SUMMARY OF KEY ENVIRONMENTAL ASPECTS AND IMPACTS

Environmental Aspects	Significant Impacts	Control Measures
Pre-Construction and Co	onstruction	
Air .	Dust and noise pollution · from construction of road facilities Increase in noise and · vibration levels ·	Limit high noise generating works during daytime (8AM-5PM); Provision of PPEs (ear mufflers) to workers; and

SUMMARY OF KEY ENVIRONMENTAL ASPECTS AND IMPACTS

Aspects	Significant Impacts	Control Measures
Pre-Construction and	Construction	
People	 Improvement in infrastructures and 	· Diligent payment of taxes/revenues
	 social services Increase in local employment 	 Priority hiring for qualified local residents without discrimination to women.

N

N

SUMMARY OF KEY ENVIRONMENTAL ASPECTS AND IMPACTS

Environmental Aspects	Significant Impacts	Control Measures
Operation		
Land	 Domestic Waste Generation 	 Coordinate with the local government in collection of solid wastes
		· Establish trash bins around the premises
Water	 Water pollution caused by treatment (desalination plant) by - products 	 Installation of grease traps Observe road safety Provide strict caution on trucks and vehicles carrying hazardous materials Quarterly water quality monitoring of the affected water bodies

SUMMARY OF KEY ENVIRONMENTAL ASPECTS AND IMPACTS

Environmental Aspects	Significant Impacts	Control Measures
Operation		
Air	 Air Pollution/Contribution to greenhouse gas emissions 	 Use of renewable energy such as solar, wind, and hydroelectric power for electricity Implement energy -efficient technologies and practices by using energy -efficient appliances and processes, and promoting fuel -efficient vehicles Establish buffer zone between facilities

SUMMARY OF KEY ENVIRONMENTAL ASPECTS AND IMPACTS

Environmental Aspects	Significant Impacts	Control Measures
Operation		
People	Uncontrollable influx of tourists and visitors	 Develop a comprehensive destination management plan that includes strategies for visitor management
	 Increased revenue for the LGU and host 	
	barangay	

Abandonment Phase

There are no intentions to abandon the facilities

PROJECT DURATION

The proposed Project is scheduled to commence in the middle of 2023 and is anticipated to have a construction/installation period of approximately fourteen (14) months

Activity		Calendar Months												
	Jun	Jul	Aug	Sept	Oct	Nov	Dec	Jan	Feb	Mar	Apr	May	Jun	Jul
Project initiation and mobilization														
Continuation of the ongoing construction of	f													1
Desalination Plant and Manager's Quarter														1
Site preparation and clearing for Specialty														
Restaurant														1
Construction of the specialty restaurant														
Interior fitout and finishing works for all														1
project components														1
Installation of necessary equipment and														
systems														
Testing and commissioning of the														1
desalination plant, manager's quarters, and	i													1
specialty restaurant														
Final inspections and handover of														
completedproject														

IEC AND PERCEPTION SURVEY

The IEC session took place on January 27, 2023, at 9:30 in the morning at the Barangay Hall of Bintuan. The session was attended by Barangay Councilor Martin Abaca



Courtesy Visit and Submission of IEC Materials to Brgy. Bintuan Barangay Representative

Perception Survey at Brgy. Bintuan Proper with Barangay Volunteers and local residents



IEC AND PERCEPTION SURVEY

Perception Survey at Sitio Lelebken, Brgy. Bintuan



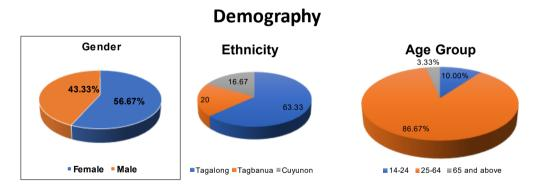


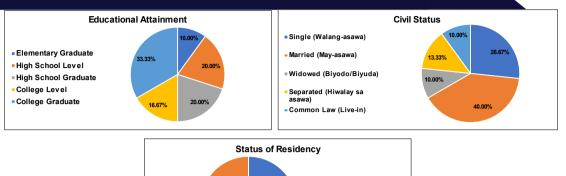
Perception Survey at Sitio Lelebken, Brgy. Bintuan

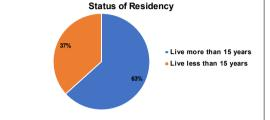


IEC AND PERCEPTION SURVEY

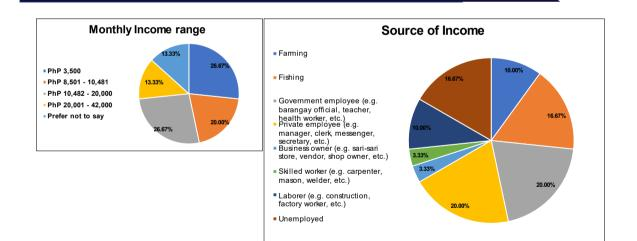
IPS were conducted after the conduct of IEC in Barangay Bintuan. Survey questionnaires were distributed to the participants that is written in both English and in Filipino. Following Roscoe's Rule of Thumb for determining sample size, a minimum of thirty (30) samples was established. Results are presented below:



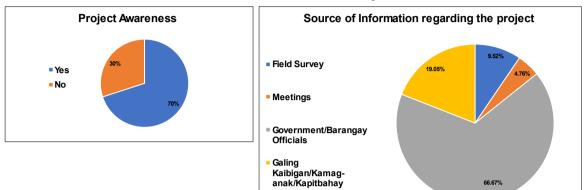




IEC AND PERCEPTION SURVEY

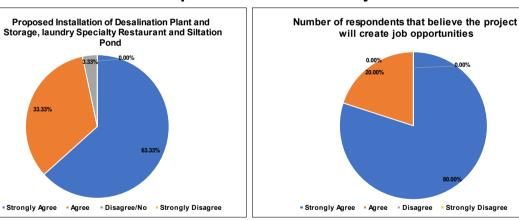




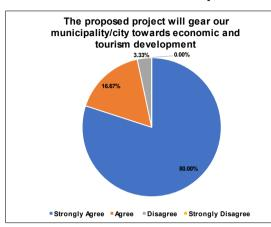


Awareness of the Project

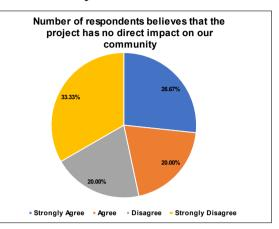
IEC AND PERCEPTION SURVEY



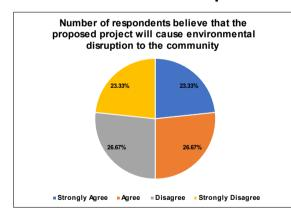
Perception towards the Project



Perception towards the Project



IEC AND PERCEPTION SURVEY



Perception towards the Project

Most respondents agree that the proposed project will greatly affect the environment and may cause water pollution, habitat alteration and deforestation. Additionally, improper waste disposal may cause damage to the ocean and the pearl farm near the project.

Majority of the respondent are looking forward for the opening of job opportunities and prioritization of hiring locals in the community, educational assistance, scholarship for the youth, donating of classrooms, supply of water and electricity, and beautification of roads